

























Name: Click or tap here to enter text.

The Louisiana Purchase Video Worksheet w visual supports

Directions: Watch The Louisiana Purchase video <https://www.youtube.com/watch?v=cBAsURdQFi0> and then answer the questions below.

1. Which map  is the way the area of the United States looked 200 years ago?
a. ☐  b. ☐ 
2. What country did the Louisiana Territory belong to in 1803?
a. ☐ England  b. ☐ France  c. ☐ United States 
3. New Orleans was an important city because it was a good trading  location at the end of the _____.
a. ☐ Mississippi River  b. ☐ Mountains  c. ☐ Pacific Ocean 
4. Who was the President  who wanted to purchase  New Orleans?
a. ☐  Benjamin Franklin
b. ☐  George Washington
c. ☐  Thomas Jefferson
5. What did France  offer to sell  the United States instead of just New Orleans?
a. ☐ Louisiana Territory  b. ☐ New York  c. ☐ Mississippi River 
6. How did the purchase  effect the size  of the United States?
a. ☐ Doubled  b. ☐ Smaller  c. ☐ Stayed Same 